Fiscal Year 2023 Property Tax Levy for Cities and Townships

Your Property Tax bill is effected by 3 things:

- 1. Property Valuation
 - The Assessor's Office determines your property value. The higher the value of your property, the more property tax you will pay
- 2. Property rollback rate

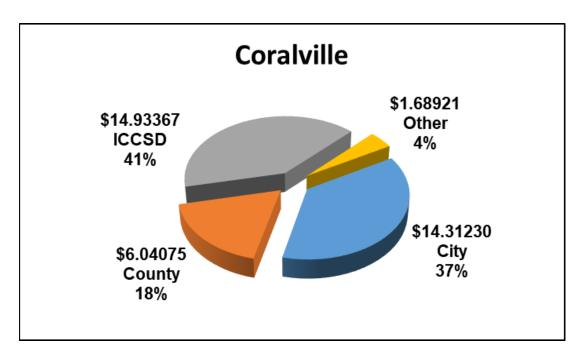
The State Legislature determines your rollback rate. The higher the rollback rate the more of your property value is taxable

3. The property tax levy rate of several entities

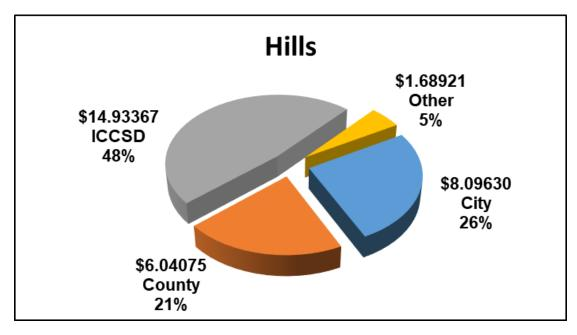
The following pages show what portion of your tax bill is effected by the county, city, school district, township, and other taxes.

Charts below show the amount of the property tax levy that each entity will receive

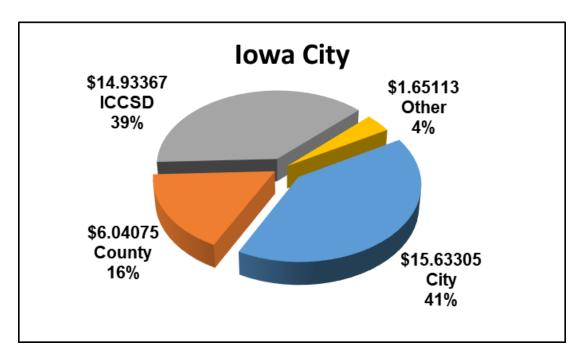
CITIES: (In alphabetical order)



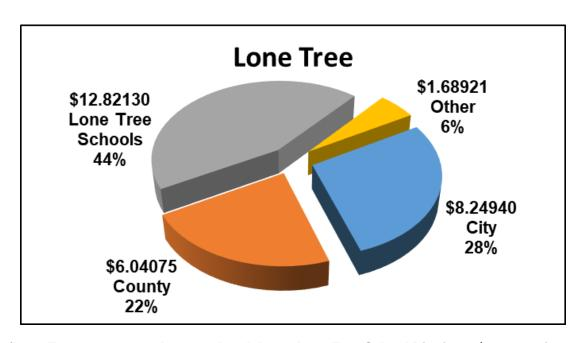
(Coralville property tax levy rate breakdown: lowa City School District at \$14.93367 is 41%, County at \$6.04075 is 18%, City of Coralville at \$14.31230 is 37%, Other at \$1.68921 is 4%)



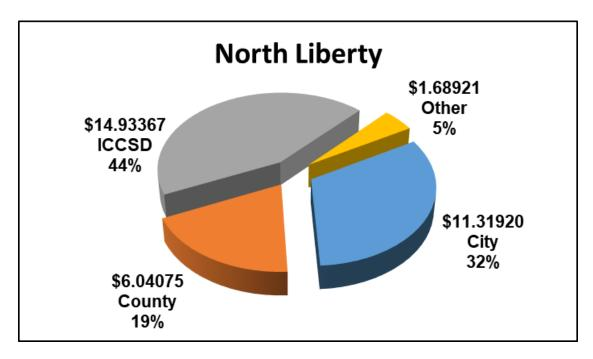
(Hills property tax levy rate breakdown: Iowa City School District at \$14.93367 is 48%, County at \$6.04075 is 21%, City of Hills at \$8.09630 is 26%, Other at \$1.68921 is 5%)



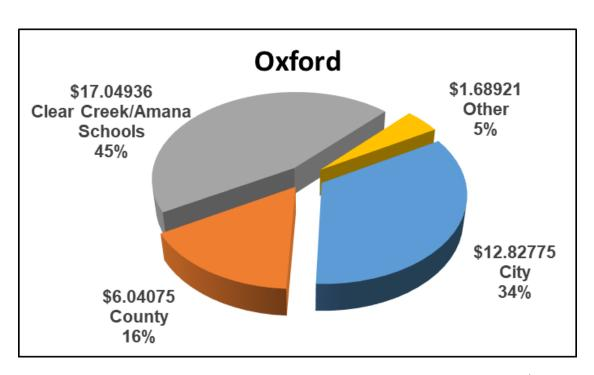
(lowa City property tax levy rate breakdown: lowa City School District at \$14.93367 is 39%, County at \$6.04075 is 16%, City of lowa City at \$15.63305 is 41%, Other at \$1.65113 is 4%)



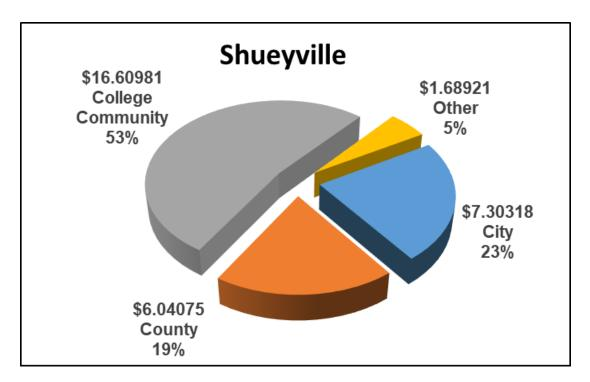
(Lone Tree property tax levy rate breakdown: Lone Tree School District at \$12.82130 is 44%, County at \$6.04075 is 22%, City of Lone Tree at \$8.24940 is 28%, Other at \$1.68921 is 6%)



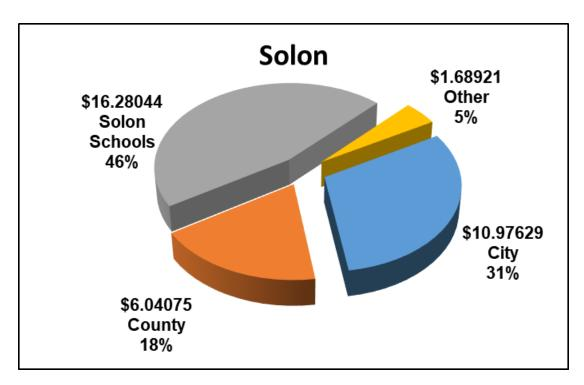
(North Liberty property tax levy rate breakdown: lowa City School District at \$14.93367 is 44%, County at \$6.04075 is 19%, City of North Liberty at \$11.31920 is 32%, Other at \$1.68921 is 5%)



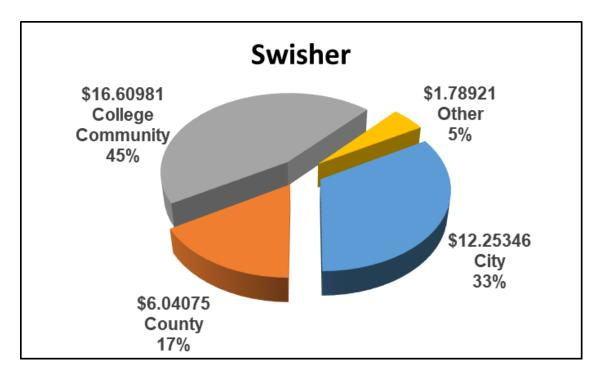
(Oxford property tax levy rate breakdown: Clear Creek/Amana School District at \$17.04936 is 45%, County at \$6.04075 is 16%, City of Oxford at \$12.82775 is 34%, Other at \$1.68921 is 5%)



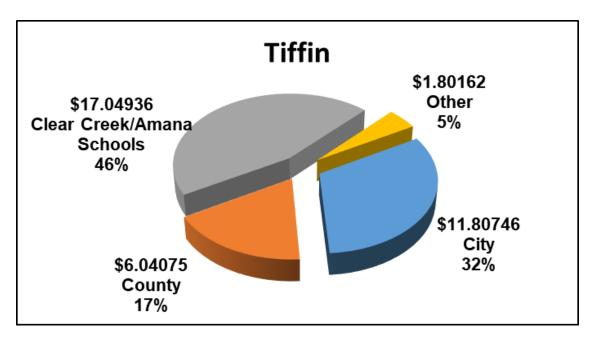
(Shueyville property tax levy rate breakdown: College Community School District at \$16.60981 is 53%, County at \$6.04075 is 19%, City of Shueyville at \$7.30318 is 23%, Other at \$1.68921 is 5%)



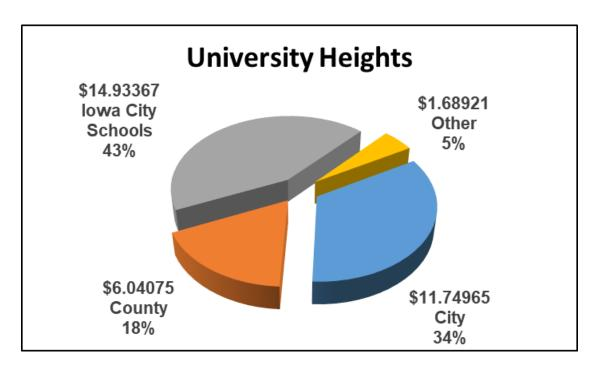
(Solon property tax levy rate breakdown: Solon School District at \$16.28044 is 46%, County at \$6.04075 is 18%, City of Solon at \$10.97629 is 31%, Other at \$1.68921 is 5%)



(Swisher property tax levy rate breakdown: College Community School District at \$16.60981 is 45%, County at \$6.04075 is 17%, City of Swisher at \$12.25346 is 33%, Other at \$1.78921 is 5%)

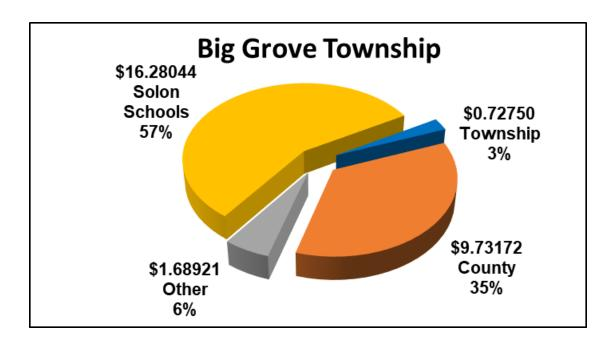


(Tiffin property tax levy rate breakdown: Clear Creek/Amana School District at \$17.04936 is 46%, County at \$6.04075 is 17%, City of Tiffin at \$11.80746 is 32%, Other at \$1.80162 is 5%)

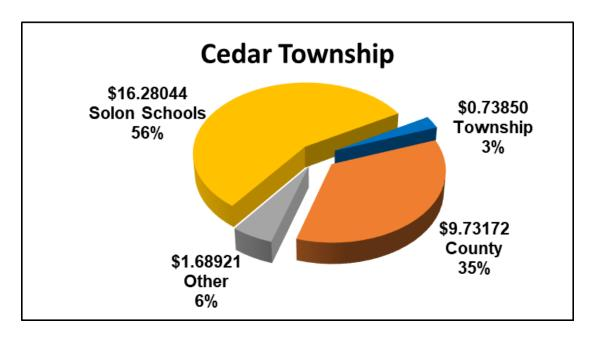


(University Heights property tax levy rate breakdown: lowa City School District at \$14.93367 is 43%, County at \$6.04075 is 18%, City of University Heights at \$11.74965 is 34%, Other at \$1.68921 is 5%)

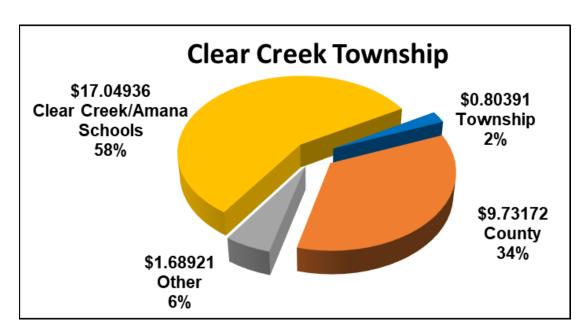
TOWNSHIPS: (In alphabetical order)



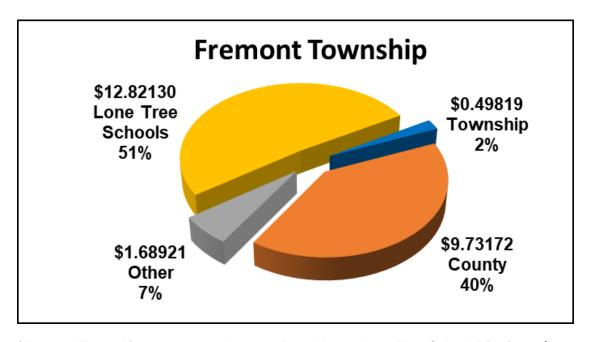
(Big Grove Township property tax levy rate breakdown: Solon School District at \$16.28044 is 57%, Other at \$1.68921 is 6%, County at \$9.73172 is 35%, Big Grove at \$0.72750 is 3%)



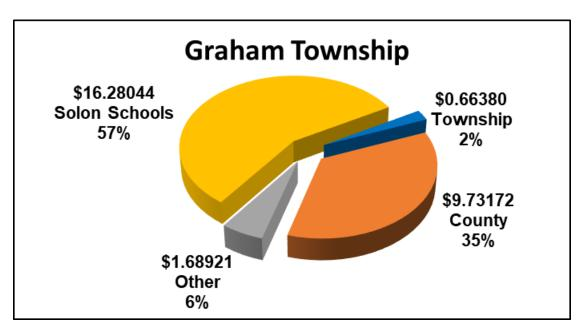
(Cedar Township property tax levy rate breakdown: Solon School District at \$16.28044 is 56%, Other at \$1.68921 is 6%, County at \$9.73172 is 35%, Cedar at \$0.73850 is 3%)



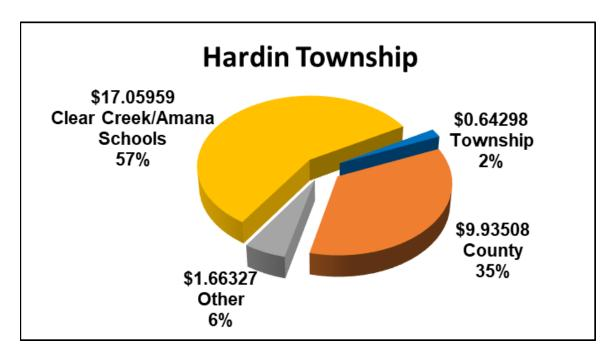
(Clear Creek Township property tax levy rate breakdown: Clear Creek/Amana School District at \$17.04936 is 58%, Other at \$1.68921 is 6%, County at \$9.73172 is 34%, Clear Creek at \$0.80391 is 2%)



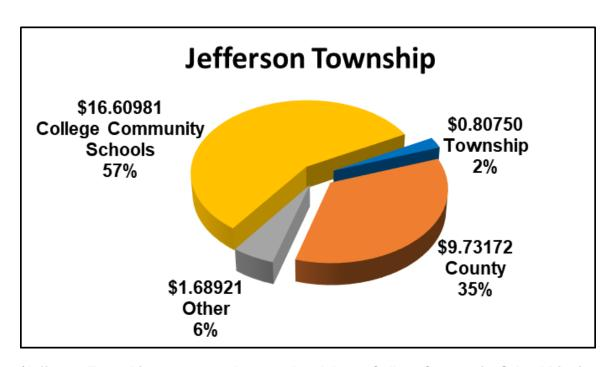
(Fremont Township property tax levy rate breakdown: Lone Tree School District at \$12.82130 is 51%, Other at \$1.68921 is 7%, County at \$9.73172 is 40%, Fremont at \$0.49819 is 2%)



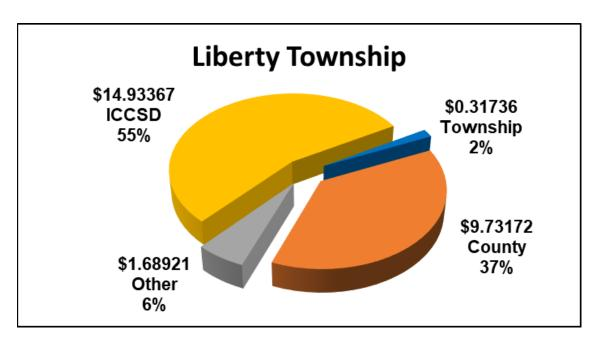
(Graham Township property tax levy rate breakdown: Solon School District at \$16.28044 is 57%, Other at \$1.68921 is 6%, County at \$9.73172 is 35%, Graham at \$0.66380 is 2%)



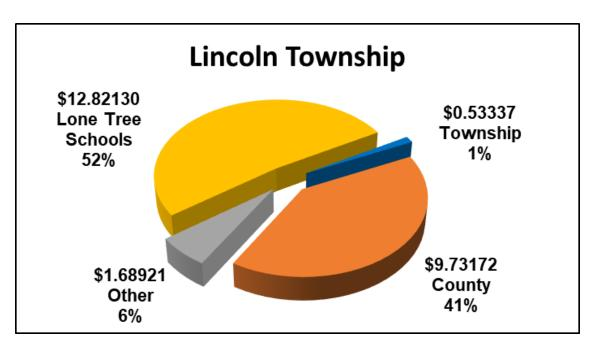
(Hardin Township property tax levy rate breakdown: Clear Creek/Amana School District at \$17.05959 is 57%, Other at \$1.66327 is 6%, County at \$9.93508 is 35%, Hardin at \$0.64298 is 2%)



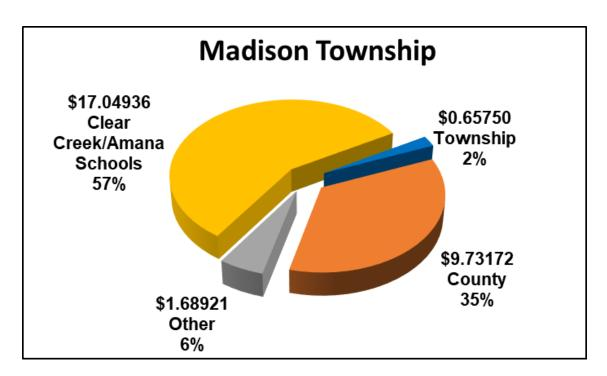
(Jefferson Township property tax levy rate breakdown: College Community School District at \$16.60981 is 57%, Other at \$1.68921 is 6%, County at \$9.73172 is 35%, Jefferson at \$0.80750 is 2%)



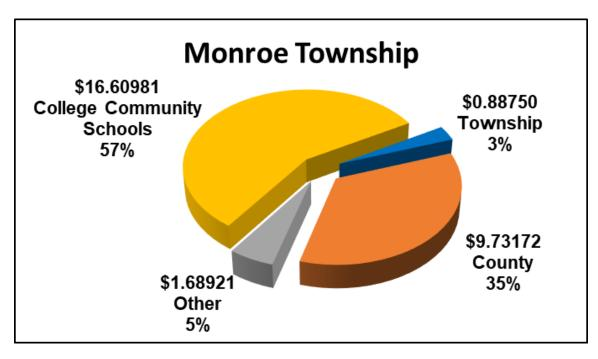
(Liberty Township property tax levy rate breakdown: Iowa City Community School District at \$14.93367 is 55%, Other at \$1.68921 is 6%, County at \$9.73172 is 37%, Liberty at \$0.31736 is 2%)



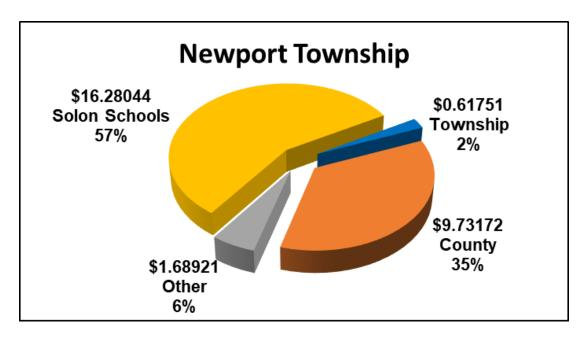
(Lincoln Township property tax levy rate breakdown: Lone Tree Community School District at \$12.82130 is 52%, Other at \$1.68921 is 6%, County at \$9.73172 is 41%, Lincoln at \$0.53337 is 1%)



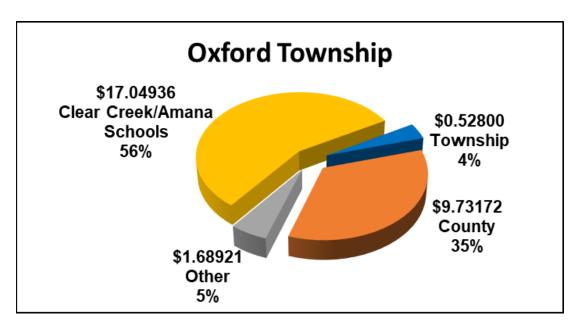
(Madison Township property tax levy rate breakdown: Clear Creek/Amana Community School District at \$17.04936 is 57%, Other at \$1.68921 is 6%, County at \$9.73172 is 35%, Madison at \$0.65750 is 2%)



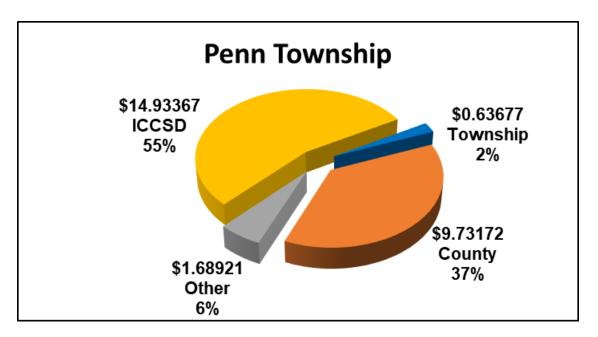
(Monroe Township property tax levy rate breakdown: College Community School District at \$16.60981 is 57%, Other at \$1.68921 is 5%, County at \$9.73172 is 35%, Monroe at \$0.88750 is 3%)



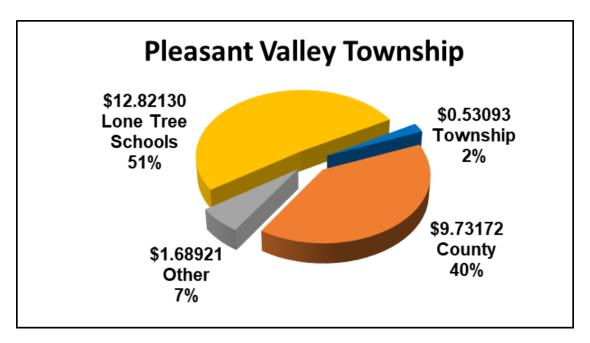
(Newport Township property tax levy rate breakdown: Solon Community School District at \$16.28044 is 57%, Other at \$1.68921 is 6%, County at \$9.73172 is 35%, Newport at \$0.61751 is 2%)



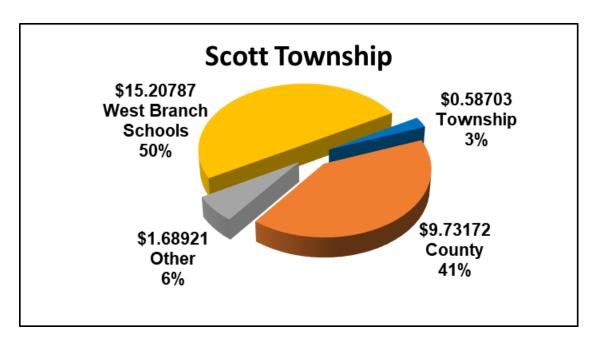
(Oxford Township property tax levy rate breakdown: Clear Creek/Amana Community School District at \$17.04936 is 56%, Other at \$1.68921 is 5%, County at \$9.73172 is 35%, Oxford at \$0.52800 is 4%)



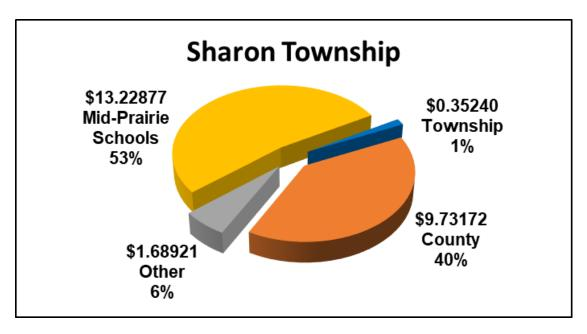
(Penn Township property tax levy rate breakdown: Iowa City Community School District at \$14.93367 is 55%, Other at \$1.68921 is 6%, County at \$9.73172 is 37%, Penn at \$0.63677 is 2%)



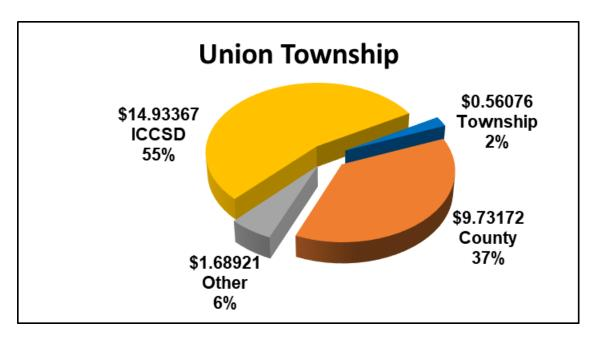
(Pleasant Valley Township property tax levy rate breakdown: Lone Tree Community School District at \$12.82130 is 51%, Other at \$1.68921 is 7%, County at \$9.73172 is 40%, Pleasant Valley at \$0.53093 is 2%)



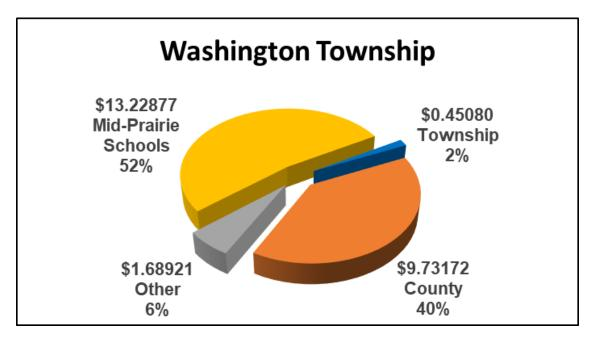
(Scott Township property tax levy rate breakdown: West Branch School District at \$15.20787 is 50%, Other at \$1.68921 is 6%, County at \$9.73172 is 41%, Scott at \$0.58703 is 3%)



(Sharon Township property tax levy rate breakdown: Mid Prairie School District at \$13.22877 is 53%, Other at \$1.68921 is 6%, County at \$9.73172 is 40%, Sharon at \$0.35240 is 1%)



(Union Township property tax levy rate breakdown: Iowa City Community School District at \$14.93367 is 55%, Other at \$1.68921 is 6%, County at \$9.73172 is 37%, Liberty at \$0.56076 is 2%)



(Washington Township property tax levy rate breakdown: Mid Prairie School District at \$13.22877 is 52%, Other at \$1.68921 is 6%, County at \$9.73172 is 40%, Washington at \$0.45080 is 2%)